#### **MOST IMMEDIATE / BY FAX**



F.2 (E)/2024-NDMA (MW/Weather Advisory-XXXII)

# Government of Pakistan Prime Minister's Office National Disaster Management Authority (HQ) Main Murree Road Near ITP Office, Islamabad



Dated: 26 March 2024

Subject: Rain-Wind / Thunderstorms with Snowfall over the Hills - Predicted in Country from 27<sup>th</sup> to 31<sup>st</sup> March 2024

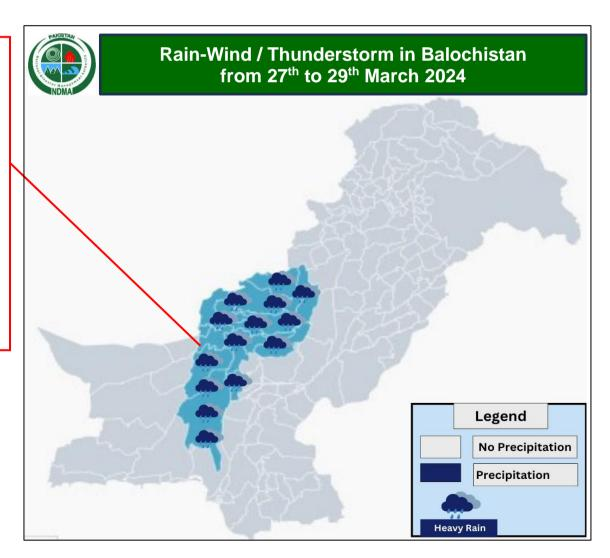
#### Reference:

- A. Winter Guidelines vide NDMA Letter No. F.2 (E)/2022-NDMA (MW/Winter-Tourist-Guidelines-2023-24) of 7 December 23
- B. NDMA letter No. F-2(E)/2023-NDMA(Winter Hazards/Preparedness) of 21 December 23.

Pakistan Meteorological Department (*PMD Press Release at Annex-A*) has forecasted that a westerly wave is entering from 27<sup>th</sup> March and likely to grip upper and central parts of the country on 28<sup>th</sup> March and persist till 31<sup>st</sup> March 2024. Under the influence, Rain-wind / Thunderstorms with snowfall over hills is expected in following areas of the country: -

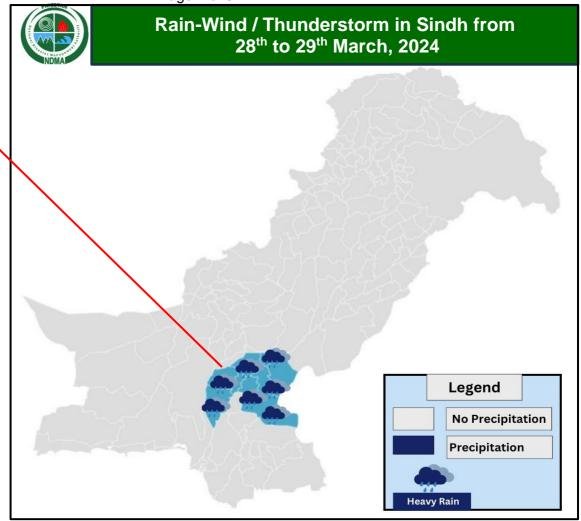
#### **Balochistan**

- Zhob
- Sherani
- Barkhan
- Musakhel
- Kohlu
- Jhal Magsi
- Kachhi
- Sibbi
- Loralai
- Ziarat
- Quetta
- Chaman
- Pishin
- Qila Abdullah
- Qila Saifullah



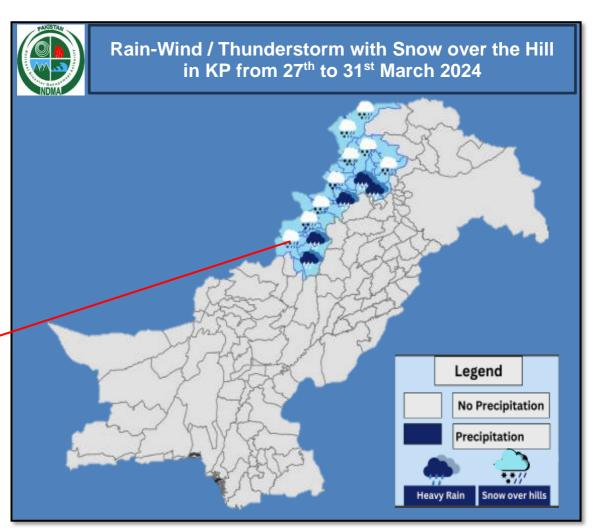
## Sindh

- Sukkar
- Jacobabad
- Kashmore
- Larkana
- Dadu
- Ghotki



#### Khyber <u>Pakhtunkhw</u>a

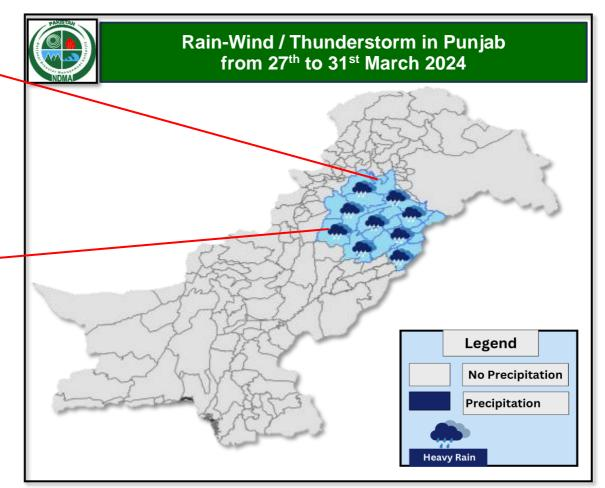
- Chitral
- Dir
- Swat
- Abbottabad
- Mansehra
- Torghar
- Kohistan
- Haripur
- Shangla
- Karak
- Peshawar
- Charsadda
- Nowshehra
- Swabi
- Buner
- Bajaur
- Kurram
- Orakzai
- Waziristan Bannu
- Kohat
- DI Khan
- Lakki Marwat
- Tank



#### <u>Islamabad</u>

#### **Punjab**

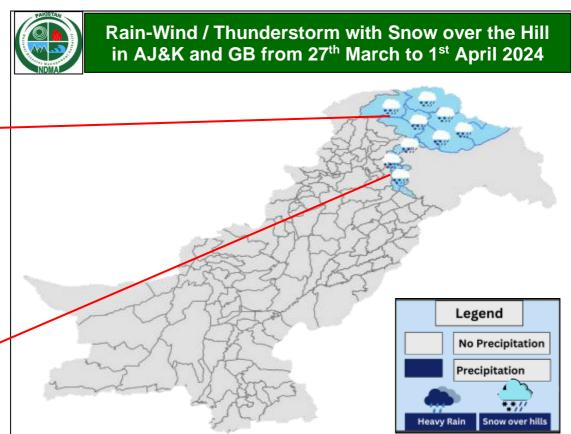
- Rawalpindi
- Murree
- Galliyat
- Rawalpindi
- Attock
- Chakwal
- Jhelum
- Gujrat
- Gujranwala
- Hafizabad
- Sialkot
- Narowal
- Lahore
- Kasur
- Okara
- Faisalabad
- TT Singh
- **Jhang**
- Mianwali
- Khushab
- Sargodha



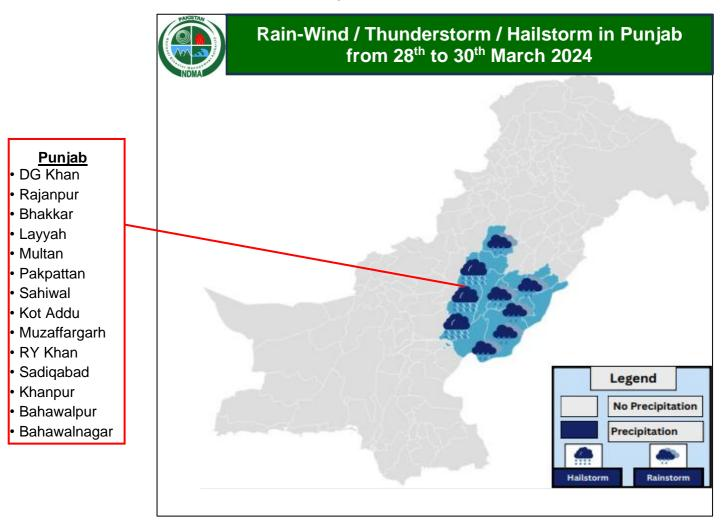
#### Gilgit **Baltista**n

- Diamir
- Astore
- Ghizer
- Skardu
- Hunza
- Gilgit
- Ghanche
- Shigar

- AJ&K Neelum valley
- Muzaffarabad
- Poonch
- Hattian
- Bagh Haveli
- Sudhanoti
- Kotli
- **Bhimber**
- Mirpur



Page 4 of 9



2. Under the influence of this weather system, following are likely impacts: -

#### a. KP, GB, Murree, Galliyat

- (1) Snowfall may disrupt roads in Murree, Galliyat, Naran, Kaghan, Dir, Swat, Kohistan, Mansehra, Abbottabad, Shangla, Astore, Hunza, Skardu, Neelum valley, Bagh, Poonch and Haveli during the forecast period.
- (2) **Tourists** are advised to **remain cautious** during the spell and check weather updates before traveling.
- (3) Electricity / other utility services may get disrupted.
- (4) Landslides, mudslides, isolated rain spells and snowfall may lead to potential road blockages in Upper Khyber Pakhtunkhwa, Murree, Galliyat, Kashmir and Gilgit Baltistan.
- (5) **Temperatures** are likely to **drop** significantly.

#### b. **Balochistan and Southern Punjab**

- (1) **Heavy rainfall** may cause **flash flooding** in local nullahs.
- (2) Hill torrents are expected in Sulaiman and the Kirthar Range.
- (3) Landslides / mudslides may lead to potential road blockages due to isolated rain spell.
- (4) Farmers are advised to remain extra cautious and plan agricultural activity accordingly during the spell.

- 3. All PDMAs / GBDMA / SDMA and ICT Administration, NHA, NH&MP, FWO, Rescue 1122, Dam Authorities, Line Departments, Ministries and Federal Agencies are required to undertake measures as per respective mandates. However, following is to be ensured by all concerned, in addition to measures deemed appropriate as per on ground situation / requirements:
  - a. Ensure **round-the-clock monitoring** of the situation through EOCs with **regular feedback** to PEOCs and NEOC.
  - DDMAs / District Administration are advised to relocate families to safe sites and shelters from mud houses in order to prevent casualties.
  - c. **Forewarn travelers** / **visitors** about risks posed from flooding / landslides and likely snowfall over mountains in vulnerable locations and **provide guidance and assistance** in case of emergencies through local administration, police and rescue services.
  - d. Ensure that in places where there is a high risk of urban floods, flash flooding, hill torrents and landslides - emergency services, personnel and equipment (such as Rescue 1122, Fire Brigade, Ambulance and Civil Defense, among others) are available.
  - e. **Preplace necessary emergency equipment** at vulnerable / strategic locations to expedite response efforts and **complete stocking** / replenishment of stocks.
  - f. NH&MP and Traffic Police to coordinate with Law Enforcement Agencies to manage and redirect traffic from affected areas to safer areas, to prevent congestion and facilitate emergency response efforts.
  - g. NHA / Line Departments to conduct regular inspections of critical infrastructure, such as bridges and roads, to identify and address any vulnerability that may lead to structural damage during heavy rainfall.
  - h. PMD / FFD / PDMAs / PIDs to **proactively monitor nullahs** / **storm water drains**, to ensure their proper functioning and prevent blockages that may lead to inundation.
  - i. Ensure widespread circulation of alerts and advisories, especially in local languages, to raise awareness and sensitize travelers / tourists and local communities in at-risk / vulnerable areas.
  - j. Coordinate with relevant departments to secure loose structures such as electrical poles, solar panels, hoardings and under-construction buildings to mitigate potential damages from dust-wind / thunderstorms.
  - k. Conduct mass public awareness campaigns to educate residents and travelers in vulnerable areas about the risks of flash flooding / landslides / avalanche / blizzard and take precautionary measures.
  - I. Advise general public to seek shelter in safe areas, such as sturdy buildings or underground structures during dust-wind / hail-thunderstorms and avoid objects that pose a risk of falling / being struck by lightning.
  - m. Strengthen coordination among all relevant departments and agencies to facilitate

- timely **sharing of information** and resources during emergency situations.
- n. **Establish reliable communication channels** with local communities to provide timely updates, instructions and emergency contact information.
- o. Advise farmers to take necessary mitigative and precautionary measures to safeguard their crops through timely harvesting, safe storage or any other precaution from adverse effects of dust-wind-thunderstorms / hailstorms and likely drop in temperatures.
- p. **Share** daily / routine **updates** with NDMA in case of any eventuality.
- 3. <u>Press Information Department Only</u>. With the request to ensure wider circulation and public awareness.
- 4. Forwarded for information / necessary action, please.

(Hammad Sadiq Rana)
Director (Response)

Tel No: 051-9087128 Fax No: 051-9030729

(DISTRIBUTION LIST ATTACHED)

#### **DISTRIBUTION LIST**

To: Secretary, Ministry of Interior, Islamabad

Secretary, Ministry of National Health Services, Regulation & Coordination, Islamabad

Secretary, Ministry of Information & Broadcasting, Islamabad

Secretary, Ministry of Climate Change, Islamabad

Secretary, Ministry of Communications, Islamabad

Secretary, Ministry of Water Resources, Islamabad

Secretary, Ministry of National Food Security & Research, Islamabad

Secretary, Ministry of Energy, Islamabad

Secretary, Aviation Division, Islamabad

Chief Secretary, Government of Balochistan, Quetta

Chief Secretary, Government of Khyber Pakhtunkhwa, Peshawar

Chief Secretary, Government of Punjab, Lahore

Chief Secretary, Government of Sindh, Karachi

Chief Secretary, Government of Gilgit Baltistan, Gilgit

Chief Secretary, State of AJ&K, Muzaffarabad

Director General, Pakistan Meteorological Department, Islamabad

Director General, Pakistan Civil Aviation Authority, Karachi

Chairman, Federal Flood Commission (FFC), Islamabad Chairman,

National Highway Authority (NHA), Islamabad

Chairman, WAPDA, Lahore

General Manager, Tarbela Dam Authority

General Manager, Mangla Dam Authority

Director General, PDMA Balochistan, Quetta

Director General, PDMA Khyber Pakhtunkhwa, Peshawar

Director General, PDMA Punjab, Lahore

Director General, PDMA Sindh, Karachi

Director General, GBDMA, Gilgit

Director General, SDMA, Muzaffarabad

Chief Commissioner, Islamabad Capital Territory

Deputy Commissioner, Islamabad Capital Territory

Principal Information Officer, Press Information Department, Islamabad

Headquarters, Frontier Works Organization (FWO), Rawalpindi

Headquarters, National Highways & Motorway Police, Islamabad

Headquarters, National Electric Power Regulatory Authority, Islamabad

Headquarters, National Transmission & Dispatch Company (NTDC), Islamabad

Headquarters, Pakistan Railways, Lahore

Cc: Secretary to Prime Minister, Prime Minister's Office, Islamabad

Secretary, Cabinet Division, Islamabad

Joint Crises Management Cell, Joint Staff Headquarters, Chaklala Cantt

Military Operations Directorate (MO-4), General Headquarters, Rawalpindi Cantt

ACNS (Operations), Naval Headquarters, Islamabad

ACAS (Operations), Air Headquarters, Islamabad

Headquarters, Pakistan Maritime Security Agency (PMSA), Karachi

Headquarters, Pakistan Coast Guards (PCG), Karachi

#### **PMD PRESS RELEASE**



Government of Pakistan
Ministry of Aviation (Aviation Division)
Pakistan Meteorological Department
Sector: H-8/2, Islamabad.

NWFC-5(10A)/2017/70

Press Release:

#### Date: 26<sup>th</sup> March, 2024 Time: 12:30 PST

#### Rain with Wind/Thunderstorm predicted in the country

Met Office informed that a westerly wave is likely to enter western parts of the country on 27th March and likely to grip upper and central parts on 28th March and likely to persist till 31st March. Under the influence of this weather system:

Khyber Pakhtunkhwa: Rain-windstorm/thunderstorm (snowfall over the mountains) is expected in Chitral, Dir, Swat, Abbottabad, Mansehra, Haripur, Kohistan, Shangla, Buner, Waziristan, Kohat, Lakki Marwat, Bannu, Dera Ismail Khan, Bajaur, Malakand, Mohmand, Karak, Khyber, Peshawar, Charsadda, Nowshera, Swabi, Mardan and Kurram with occasional gaps from 27th to 31st March. Isolated heavy fall and hailstorm is also expected on 29th & 30th March.

Gilgit-Baltistan/Kashmir: Rain-wind/thunderstorm (snowfall over the hills) is expected in Gilgit-Baltistan (Diamir, Astore, Ghizer, Skardu, Hunza, Gilgit, Ghanche, Shigar), Kashmir (Neelum valley, Muzaffarabad, Rawalakot, Poonch, Hattian, Bagh, Haveli, Sudhanoti, Kotli, Bhimber, Mirpur) with occasional gaps from 27th March to 01st April. Isolated heavy fall and hailstorm is also expected on 29th & 30th March.

Punjab/Islamabad: Rain-wind/thunderstorm is expected in Murree, Galliyat, Islamabad/Rawalpindi, Attock, Chakwal, Jhelum, Mandi Bahauddin, Gujrat, Gujranwala, Hafizabad, Sialkot, Narowal, Lahore, Kasur, Okara, Faisalabad, Toba Tek Singh, Jhang, Khushab, Sargodha and Mianwali with occasional gaps from 27th (evening/night) to 31st March. Rain-wind/thunderstorm is also expected in Dera Ghazi Khan, Rajanpur, Bhakkar, Layyah, Multan, Pakpattan, Sahiwal, Kot Addu, Muzaffargarh, Rahim Yar Khan, Sadiqabad, Khanpur, Bahawalpur and Bahawalnagar with occasional gaps from 28th to 30th March. Isolated windstorm/hailstorm is also expected in the province during the forecast period.

Balochistan: Rain-wind/thunderstorm is expected in Zhob, Sherani, Barkhan, Musakhel, Kohlu, Sibbi, Jhal Magsi, Loralai, Ziarat, Quetta, Chaman, Pishin, Qila Abdullah, Qila Saifullah, Kalat and Khuzdar from 27th to 29th March. Dry weather/dust raising winds is expected in southern parts of the province.

<u>Sindh:</u> Rain-wind/thunderstorm is expected in Sukkur, Jacobabad, Kashmore, Larkana and Dadu on <u>28<sup>th</sup> & 29<sup>th</sup> March.</u> Dry weather/dust raising winds is expected in southern parts of the province.

#### Possible Impacts and advises:

- Moderate to heavy rainfall may trigger landslides in Upper Khyber Pakhtunkhwa, Murree, Galiyat, Kashmir and Gilgit Baltistan and may affect the vulnerable points during 29th / 30th March.
- Windstorm/hailstorm and lightning may damage standing crops, loose structures like electric poles, vehicles and solar panels etc.
- Tourists and farmers are advised to remain cautious during the wet period.
- Temperatures are likely to drop during the wet spell.

Note: All concerned authorities are advised to remain "ALERT" and take necessary measures to avoid any untoward situation during the forecast period.

For latest updates: <a href="https://www.pmd.gov.pk/en/">https://www.pmd.gov.pk/en/</a>

#### Distributions:

- 1. MS to PM, Islamabad
- PS to Minister for Aviation Division
- 3. Secretary Aviation Division
- 4. Chief Sec Punjab, KP, GB, Kashmir, Balochistan & Sindh
- 5. Secretary Irrigation Punjab, KP, GB, Kashmir, Balochistan & Sindh
- 6. Secretary Agriculture Punjab, KP, GB, Kashmir, Balochistan & Sindh
- Chairman NDMA
- 8. Chairman NHA
- 9. IG Motorways
- 10. DG's PDMA & SDMA
- 11. Secretary MOCC & Water Resources.
- Secretary National Food Security and Research
- Chairman FFC & IRSA
- 14. Director to Minister for MOCC
- 15. Chief Commissioner Islamabad
- 16. Commissioner Rawalpindi
- 17. Rescue 1122
- 18. Directors RMC's & Electronic and Print Media.

Spokesperson

#### Page 9 of 9

#### PMD PRESS RELEASE (URDU)



Government of Pakistan
Ministry of Aviation (Aviation Division)
Pakistan Meteorological Department
Sector: H-8/2, Islamabad.

NWFC-5(10A)/2017/70

پریس بلیز

Date: March 26<sup>th</sup>, 2024 Time: 12:30 PST

# ملک میں تیز ہواؤں اور گرج چک کے ساتھ بار شول کی پیش گوئی

تحکمہ موسمیات کے مطابق ایک مغربی ہواؤں کاسلسلہ 27مارچ کو ملک کے مغربی حصوں میں داخل ہو گااور 28مارچ کو بالا ٹیاور وسطی حصوں کواپٹی لپیٹ میں لے گاجو کہ 11مارچ تک ملک کے بالا ٹیاور وسطی علاقوں میں بارش کا سب بے گا۔ جس کے باعث:

غیر گون گوا: 27 مے 31 مل کی مروت، بنول، ڈیر، سوات، ایب آباد، مانسبرہ، ہری پور، کوہتان، شانگلہ، بوئیر، باجوڑ، وزیرستان، کوباٹ، ککی مروت، بنول، ڈیرہ اساعیل خان، مالاکٹر، مجمند، کرک، خیبر، پشاور، چارسدہ، نوشہرہ، صوابی، مردان اور کرم میں تیز ہواؤں/آئد ھی اور گرج چک کے ساتھ وقتے وقتے ہارش اور پہاڑوں پر بر قباری کاامکان۔ 29 اور 30 مل کی بھی توقع۔

کی بھی توقع۔

گلت بلتتان / مشیر: 27 سے 10 اپریل کے دوران گلت بلتتان (دیامیر، استور، غذر، اسکر دو، ہنزہ، گلت، گانچے، شگر)، مشیر (وادی نیلم، مظفر آباد، راولا کوٹ، پونچے، بٹیال، باغ، حویلی، سد ھنوتی، کو ٹلی، جمبر، میر پور) میں تیز، بواؤں اور گرج بیک کے ساتھ وقفے وقفے سے بارش اور پہاڑوں پر برفباری کا امکان۔ 19واور 10 مل کا کے دوران چند، مقامات پر موسلاد ھاربارش اور ژالہ باری کی بھی توقع۔

پر کسی بر اوروں اور مری بیٹ سے من طاوع ہوت ہے بار میں اور الیار اولینڈی، انگ، پکوال، جہلم، منڈی بہاؤالدین، گجرات، گوجرانوالد، حافظ آباد، سیالکوٹ، نارووال، لاہور، قصور، اوکاڑہ، فیصل آباد، ٹوبہ ٹیک عظمی، خوشاب، سر گودھااور میانوالی بیس تیز ہواؤں /آئد ھی اور گرج چک کے ساتھ بارش کا امکان۔ 28 سے 20 الرق کے دوران ڈیروغازی خان، راجن پور، بھر، لید، ملتان، پاکتن، سائیوال، کوٹ، دوران دیرو منظر گرھ، جینگ، خوشاب، سر گودھااور میانوالی بیس تیز ہواؤں /آئد ھی اور گرج چک کے ساتھ بارش متوقع۔ اس دوران بھن امطاع میں چیر مقالت پر بھر اور بہاد لیور اور بہاد لیکر میں تیز ہواؤں اور گرج چک کے ساتھ بارش متوقع۔ اس دوران بھن امطاع میں چیر مقالت پر بھواؤں اور گرج چک کے ساتھ بارش متوقع۔ اس دوران بھی میں میں میں ہوران اور گرج چک کے ساتھ بارش متوقع۔ اس دوران بھی میں میں ہوران ہور کی ہیں توقع۔ سیف اللہ، قالت اور خضد ار میں تیز ہواؤں اور گرج چک کے ساتھ بارش کا امکان۔ صوبے کے جنوبی اضلاع میں موسم خشک اور گرد آلود ہوائی طف کی توقع ہے۔
ساتھ بارش کا امکان۔ صوبے کے جنوبی اضلاع میں موسم خشک اور گرد آلود ہوائی طف کی توقع ہے۔

سد 38اور 29 ارق کر دوران عمر جیکب آباد، کشور ، الرگانداور داد ویش تیز بواؤل اور گرخ چک کے ساتھ بارش کاامکان ۔ صوبے کے جنوبی اضلاع میں موسم خشک اور گرد آلود بوائس چلنے کی توقع ہے۔

### مكندا ثرات اوراحتياطي عدابير:

- 29 ور 30 ار چ کو جزیارش کے باعث بالا کی خیر پختو تو ام ری گلیات، تشمیراور ملک بلتتان میں لینڈ سلائڈ نگ کا مجی خداف
- آئد هی اجکز ارثالہ باری اگرج بک اور تیز بارش کے باصف کھڑی فسلوں، کمزور افزاسٹر کی ( بیل کے تھیے، گاڑیوں سولر ڈیٹل و فیر ہا کو نقصان کاائدیشہ۔
  - ساحوں اور کسانوں کوآئد ھی/ ہارش کے دوران مخاط رہنے کی ہدایت۔
    - بارش کے دوران درجہ حرارت ش کی کاامکان۔

لوث: تمام متعلقه ادارول کواس دوران "الرث"رینے کی ہدایت کی حاتی ہے۔

تازه ترین معلومات کے لئے: https://www.pmd.gov.pk/en/

#### Distributions:

- 1. MS to PM, Islamabad
- 2. PS to Minister for Aviation Division
- 3. Secretary Aviation Division
- 4. Chief Sec Punjab, KP, GB, Kashmir, Balochistan & Sindh
- Secretary Irrigation Punjab, KP, GB, Kashmir, Balochistan & Sindh
- 6. Secretary Agriculture Punjab, KP, GB, Kashmir, Balochistan & Sindh
- Chairman NDMA
- 8. Chairman NHA
- 9. IG Motorways
- 10. DG's PDMA & SDMA
- 11. Secretary MOCC & Water Resources.
- 12. Secretary National Food Security and Research
- 13. Chairman FFC & IRSA
- 14. Director to Minister for MOCC
- 15. Chief Commissioner Islamabad
- 16. Commissioner Rawalpindi
- 17. Rescue 1122.
- 18. Directors RMC's & Electronic and Print Media

ترجمان(محكمه موسميات)