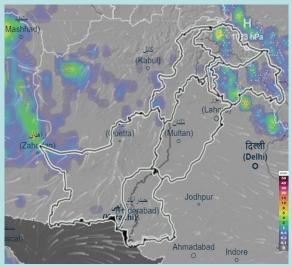


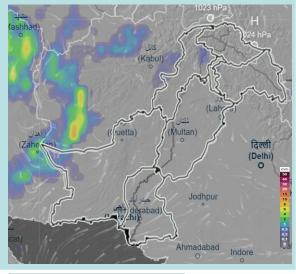
# NEOC Probabilistic weather Outlook (23<sup>rd</sup> to 30<sup>th</sup> April) (NDMA) - Pakistan



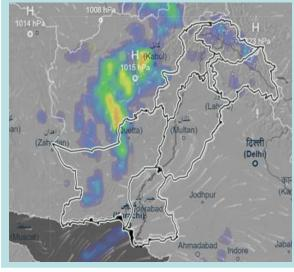




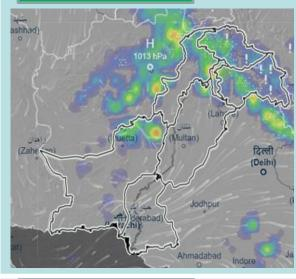
24<sup>th</sup> April 2024



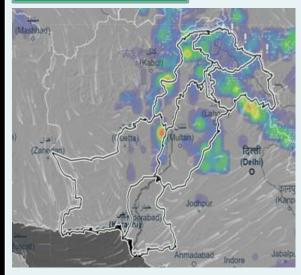
25<sup>th</sup> April 2024



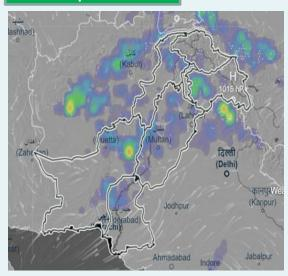
26<sup>th</sup> April 2024



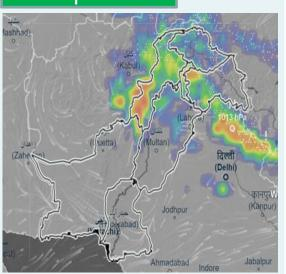
27<sup>th</sup> April 2024



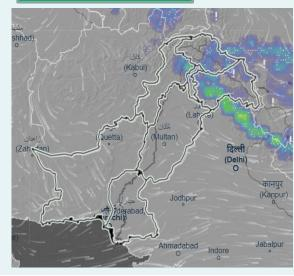
28<sup>th</sup> April 2024



29<sup>th</sup> April 2024



30<sup>th</sup> April 2024

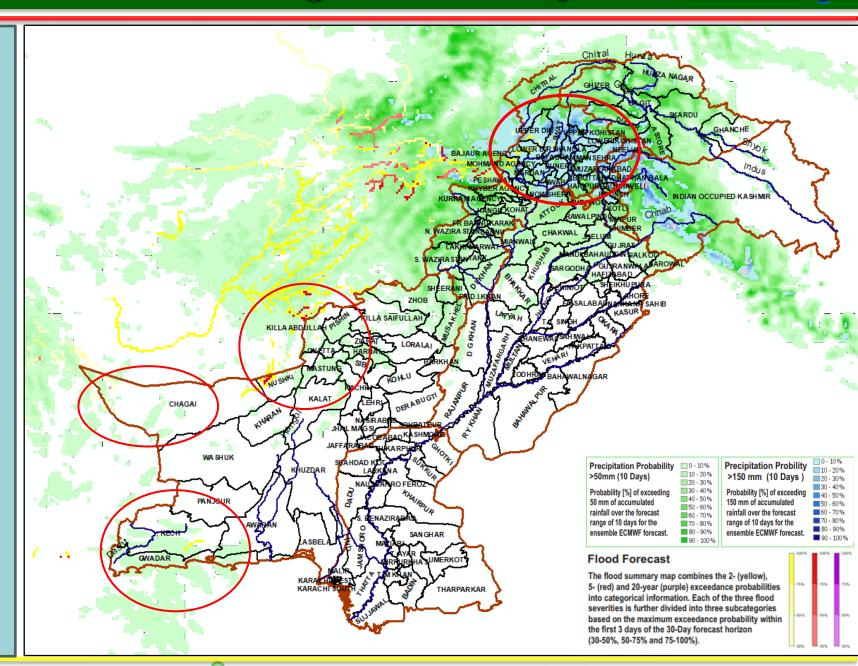




### Likely Exposed Areas for Flash/Riverine Flooding from 23<sup>rd</sup> to 29<sup>th</sup> April 2024

#### **Potential Impact:**

- Moderate heavy generate flash flooding in local nullahs/streams of Balochistan & flash and riverine flooding in Khyber Pakhtunkhwa & AJK.
- Localized flooding may disrupt roads during the forecasted period.
- Rainfall may generate flash flooding in hill torrents of DG Khan and Rajanpur.
- **Local residents & tourists** advised avoid unnecessary traveling and are advised to remain cautious during the spell and check weather updates before traveling.
- **Electricity /other utility services may** get disrupted.



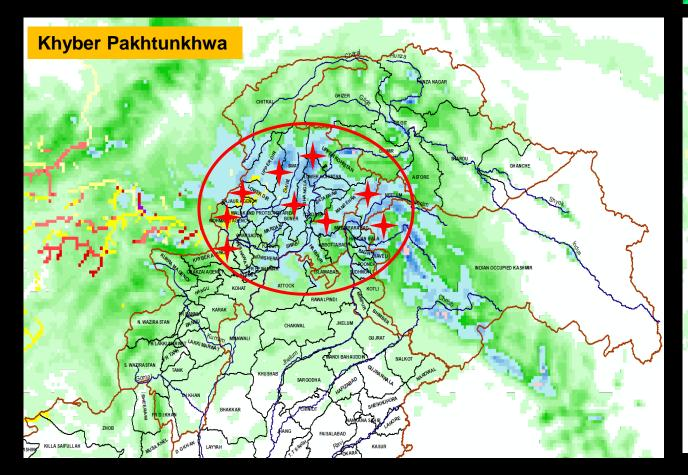


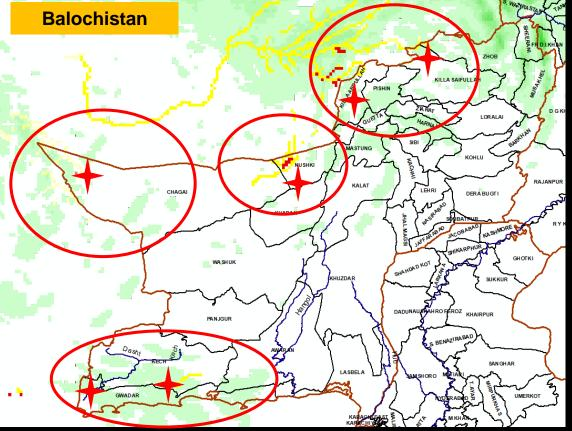
## **National Disaster Management Authority (NDMA) - Pakistan**



Moderate to Heavy rainfall is anticipated so River Kabul at Nowshera and its tributaries are likely to remain in rising trend with Medium to Very High Flood levels during the forecast period. These rains are likely to cause a surge in water levels within streams and nullahs of Kabul catchment area.

Moderate to Heavy rainfall may generate flash flooding in local nullahs/Streams of Balochistan specially (Gwader, Kech, Chagai, Nuskhi, Killa Abdullah, Killa Saifullah, Pasin and Zhob) and low lying surrounding areas.



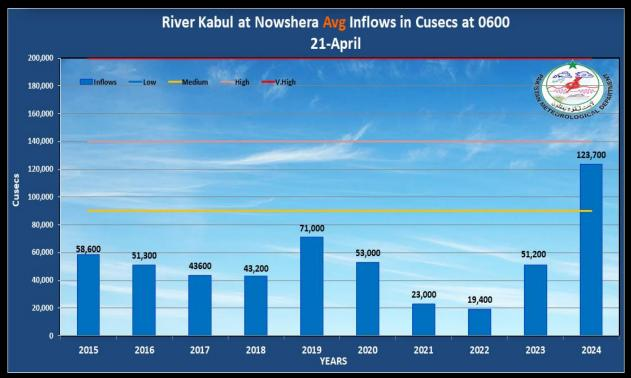


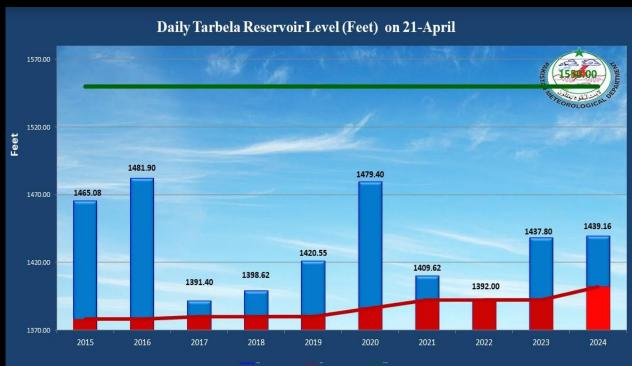


### **National Disaster Management Authority (NDMA) - Pakistan**



- River Kabul at Nowshera is likely to remain in rising trend with Medium to Very High Flood levels during the forecast period. Current Flood Level at Nowshera is 123,700 cusec which is expected to reach above 200,000 cusec from 26<sup>th</sup> to 29<sup>th</sup> April.
- River Swat is also expected to show rising trends in the forecast period with discharges reaching above 100,000 cusec at Munda headwork
- River Mingora is expected to show rising trends with discharge reaches up to 40,000 cusecs.
- All the main rivers of Indus River System (Indus, Jhelum, Chenab, Ravi, Sutlej) are expected to flow with normal discharges.





### **Anticipated exposure for likely exposed districts for flooding**



#### **NATIONAL EMERGENCY OPERATION CENTER (NEOC) FLOOD FORECAST**



#### ANTICIPATED EXPOSURE

#### **Exposed Elements**

Districts	Settlements	Population	Health	No of Roads	Schools	Bridges
T	T	Bal	ochistan	1	ſ	Ť
Kech	33	9,876	07	05	37	14
Khuzdar	55	16,392	06	12	23	20
Awaran	17	5,034	02	02	09	09
Kalat	34	10,224	05	04	06	03

		Khyber	Pakhtunkh	iwa	1	
Dir	21	6,294	04	03	29	12
Malakand	16	4,530	06	16	63	35
Swabi	14	3,354	05	06	38	37
Kohistan	23	6,900	03	02	04	29
Mardan	15	4,530	05	16	63	36
Shangla	19	5,832	02	30	36	28
Charsada	14	4,158	05	59	41	24
Swat	12	3,354	04	05	35	37
Nowshera	45	13,590	06	44	53	25

			Punjab			
DG Khan	54	16,242	07	05	21	14
Rajanpur	47	14,196	05	02	39	24

#### **LEAD RESPONDER**

- Balochistan (PDMA)
- Khyber Pakhtunkhwa (PDMA)
- Punjab (PDMA)
- PTA (Pakistan Telecommunication Authority)
- Food Authorities (Balochistan, KP)
- Health Department and NHA (National Highway Authority)
- NDMA, Federal Organizations Including Military, WAPDA, Key Ministries
- Rescue 1122, UN Organization, Areas NGOs (Names as per NDMA index)

Expected Occurrence Time

23rd April to 29th April 2024

